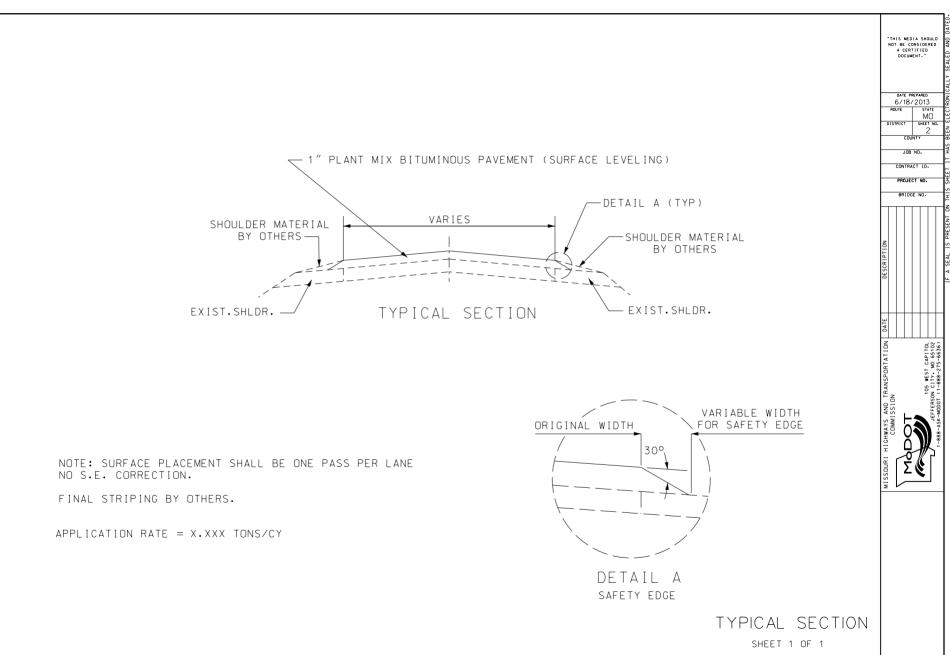
MISSOURI	HIGHWAYS AND TRANSPORTATION PLANS FOR PROPOSED STATE HIGHWAY	COMMISSION	INDEX OF SHEETS DESCRIPTION TITLE SHEET	IBER 1 2 - 3 - 4 - - 6 - 1 - 1 - 1 - 1 - 1 - 1 - 1 - 1 - 1 - - 1 -	1 HICHWAYS AND TRANSPORTATION ALL HICHWAYS AND TRANSPORTATION DOTE NOL TEANNED COMMISSION OTHE MEDIA PROTOCOM COMMISSION DIRECT STATE STATE STATE </th
			EQUATIONS AND EXCEPTIONS: TOTAL CORRECTIONS NET LENGTH OF PROJECT STATE LENGTH CLC_01_THUE_06_2013.dgr		



CLC_02_Typical_06_2013.dgn 11:22:26 AM 6/18/2013

MISSOURI HIGHWAYS AND TRANSPORTATION COMMISSIO	MISSOUR	HIGHWAYS	AND TRANSP	ORTATION	COMMISSION
--	---------	----------	------------	----------	------------

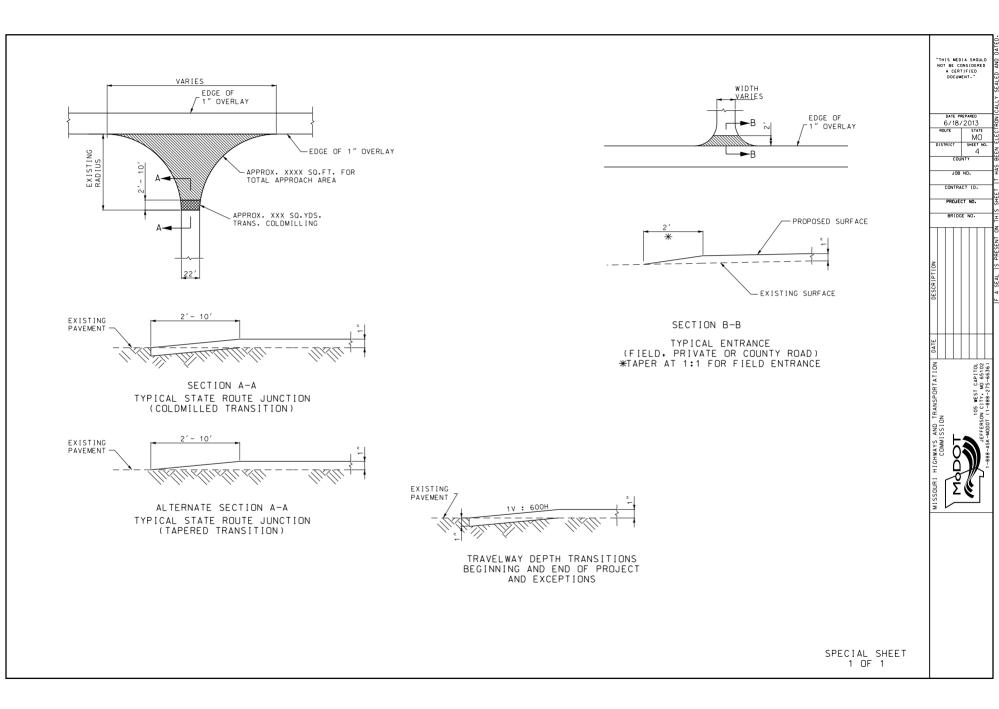
"THIS MEDIA SHOULD NOT BE CONSIDERED A CERTIFIED DOCUMENT."

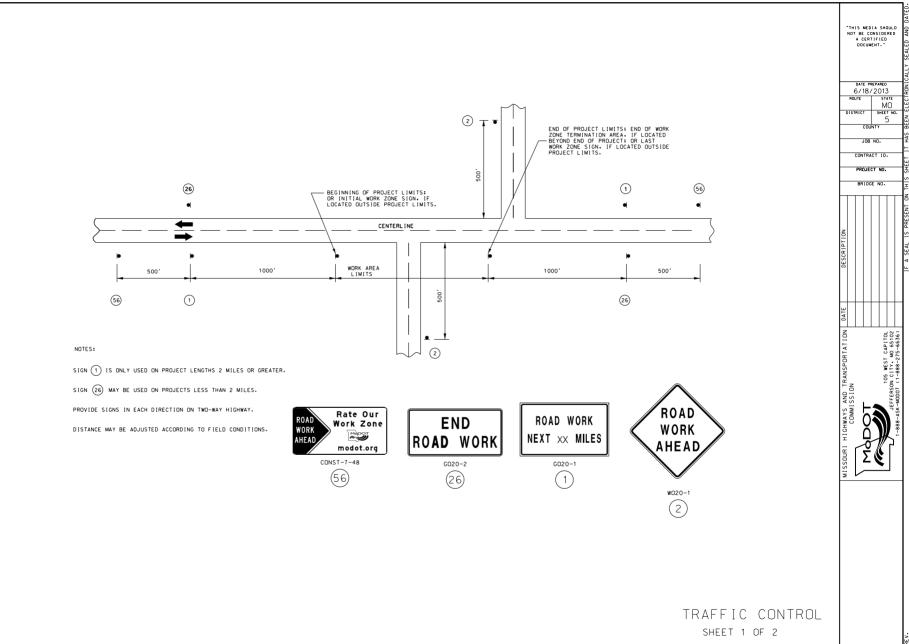
IS PRF

A SEAL

SUMMARY OF QUANTITIES

	STATE MO SHEET NO.
BITUMINOUS PAVEMENT SURFACE LEVELING PG64-22 OG MILE NET AVERAGE QUANTITY TACK REMARKS LENGTH WIDTH .08 GAL/SO.YD. REMARKS MULES FEET TONS(1) GALLONS AURAN GALLONS GALLONS Image: Comparison of the state	SHEET NO.
OG MILE NET AVERAGE QUANTITY TACK REMARKS LENGTH WIDTH .08 GAL/S0.YD. .08 GAL/S0.YD. .08 GAL/S0.YD. MILES FEET TONS(1) GALLONS .08 GAL/S0.YD. MILES FEET TONS(1) GALLONS .08 GAL/S0.YD. Image: Comparison of the state	
LENGTH WIDH .00 GAL/SU.TD. Image: Constraint of the state of the s	3
Image: Section of the section of th	ō.
Image: Constraint of the second se	10.
Image: Constraint of the second se	ND.
(1) SEE SHEET 2, FOR APPLICATION RATE BITUMINOUS PAVEMENT SURFACE LEVELING PG64-22 (INTERSECTIONS/ENTRANCES) LOG MILE NET LOG MILE NET LOG MILE NET 0.08 GAL/SO.YD. REMARKS	NO.
LOG MILE NET AVERACE QUANTITY TACK REMARKS	
LOG MILE NET AVERACE QUANTITY TACK REMARKS	
LENGTH WIDTH - OB GAL/SO.YD.	
MILES FEET TONS(1) GALLONS	
TOTAL TOTAL	
TRPM (YELLOW), TYPE 2 (CENTERLINE)	
LUG MILE UUG MILE OUANTITY REMARKS SIGN SIGN SIZE AREA OTY. TOTAL AREA OTY. AREA DESCRIPTION	P1T0L 65102 6636
NO. (in.) (ff. ²) AREA (ff. ²) DESCRIPTION	T CA MO -275-
(2) ** W020-1 48 × 48 16.00 X XXX ROAD WORK AHEAD FLAG ASSEMBLIES Description	5 WES 1174.
Image: Constraint of the second sec	105 WEST CAPITOL JEFFERSON CITY, MO 65102 5K-MODOT (1-888-275-6636)
Image: Constraint of the constraint	PRER - MODO
TOTAL ① ★ GO20-1 GO x 24 10.00 2 20 ROAD WORK NEXT XX MILES ↓ ○ ↓ ○ ↓ ○ ↓ ○ ↓ ○ ↓ ○ ↓ ○ ↓ ○ ↓ ○ ↓	ASK-
NOTE: FINAL STRIPING DONE BY OTHERS. O M OOLO 1 OO X 21 TOTOG 2 Los Main Activity Minices (Control of the Minices (Contro	-888
	17
	2
COO MILL COMMILL COMMILL COMMILE COMMILL COMMILE COMMILL COMMILE	<u> </u>
60 CONST-7-48 48 × 24 8.00 2 16 RATE OUR WORK ZONE	
616-10.05 CONSTRUCTION SIGNS TOTAL XXX.XX * IF LESS THAN TWO (2) MILES, DELETE SIGN NO. 1.	
** ADDITIONAL SIGN NO. 2 USED AS SHOWN ON TRAFFIC CONTROL	
SHEET 1 OF 3 AND AS DIRECTED BY ENGINEER.	
NOTE:	
NOTE: FOR TEMPORARY EDGELINE TYPES SEE STD PLAN 620.10. FINAL STRIPING DONE BY OTHERS. REFER TO STANDARD PLAN 616.10 AND 903.03 FOR	
SIGN AND SIGN MOUNTING REQUIREMENTS.	
ITEM ND. OTY. DESCRIPTION	
616-10.25 X CHANNELIZERS (TRIM-LINE) SHEET 1 OF 1	
SHEELLUF	
CLC_03_Quantities_06_2013.dgn 11:22:32 AM 6/1	/18/2013





CLC_05_Traffic_Control_1_06_2013.dgn 11:32:26 AM 6/18/2013

