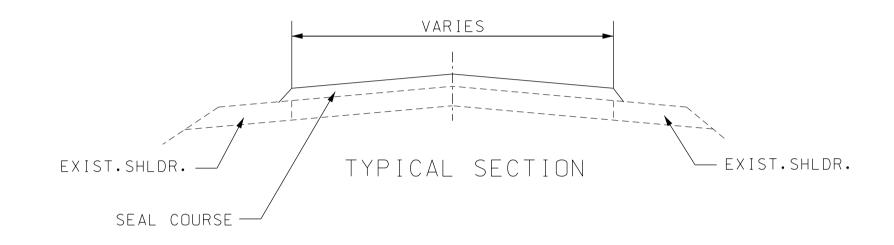
## MISSOURI HIGHWAYS AND TRANSPORTATION COMMISSION PLANS FOR PROPOSED STATE HIGHWAY

INDEX OF SHEET	S	"THIS MEDIA SHOULD NOT BE CONSIDERED
DESCRIPTION	SHEET NUMBER	"THIS MEDIA SHOULD NOT BE CONSIDERED A CERTIFIED DOCUMENT." DATE PREPARED 8/29/2011 ROUTE STATE MO DISTRICT SHEFT NO.
TITLE SHEET	- 1	
TYPICAL SECTIONS (TS) (1 SHEET) OUANTITIES (OU) (1 SHEET)	2 3	DATE PREPARED 8/29/2011
TRAFFIC CONTROL SHEETS (TC)		ROUTE STATE
		DISTRICT SHEET NO. 1 COUNTY
		COUNTY JOB NO.
		JOB NO.
		CONTRACT ID.
		PROJECT ND.
		BRIDGE NO.
		BRIDGE NO.
		110N
		DESCRIPTION
		DES
		DATE
		NT I 01 P 1 T 01 6636
		ORT/ 57 CA -275-
		TRANSPORTATION N 105 WEST CAPITOL 105 WEST CAPITOL 0N CITY, MO 65102 (1-888-275-6636)
LENGTH OF PROJE	ECT	MISSOURI HIGHWAYS AND COMMISSI COMMISSI
BEGINNING OF PROJECT		
END OF PROJECT		
APPARENT LENGTH	MILES	
EQUATIONS AND EXCEPTIONS:		
		I W
TOTAL CORRECTIONS		
NET LENGTH OF PROJECT STATE LENGTH		
001_SEAL_COAT_	Title.dgn 8:2.	3:57 AM 8/29/2011



STRIPING TO BE COMPLETED BY OTHERS. NOTIFY ENGINEER TWO WEEKS PRIOR TO PROJECT COMPLETION

AGGREGATE APPLICATION RATE: BINDER APPLICATION RATE:

	ROI	DO DO DAT B/ JTE RIC			ARED ST. ST. BHEE	1 10		AS BEEN ELECTRONICALLY SEALED AND DATED.
		CON		ст	ID NO.	•		IS PRESENT ON THIS SHEET IT HAS BEEN
DESCRIPTION								IF A SEAL IS PRESENT
AISSOURI HIGHWAYS AND TRANSPORTATION   DATE	COMMISSION		MoDOT		105 WEST CAPITOL	JEFFERSON CITY, MD 65102	1-888-ASK-MODOT (1-888-275-6636)	
~		-						

# TYPICAL SECTION

SHEET 1 OF 1

002\_SEAL\_COAT\_Typical.dgn 8:25:23 AM 8/29/20

## **MISSOURI HIGHWAYS AND TRANSPORTATION COMMISSION**

SUMMARY OF QUANTITIES

			С	ONSTRU	CTION SIGN	ING
SIGN NO.	SIGN	SIZE (in.)	AREA (ft.²)	QTY.	TOTAL AREA (ft.²)	DESCRIPTION
2 **	WO20-1	48 × 48	16.00	Х	XXX	ROAD WORK AHEAD
7	W020-4	48 × 48	16.00	4	64	ONE LANE ROAD AHEAD
8	W020-7a	48 × 48	16.00	4	64	FLAGGER (SYMBOL) (WITH FLAGS)
4 & 29	R2-1	36 × 48	12.00	8	96	SPEED LIMIT XX () 3-XX MPH (5) 3-XX MPH
64	G023-1	36 x 12	3.00	4	12	WORK ZONE PLAQUE
3	W3-5	36 × 36	9.00	4	36	REDUCED SPEED AHEAD (SYMBOL) (3) 3-XX MPH
1 *	GO20-1	60 × 24	10.00	2	20	ROAD WORK NEXT XX MILES ① 2-XX MILES
20	G020-2a	48 × 24	8.00	2	16	END ROAD WORK
39	WO8-12	36 x 36	9.00	Х	xx.xx	NO CENTER STRIPE
63	G020-4	36 × 18	4.75	Х	xx.xx	PILOT CAR FOLLOW ME
30	W08-12a	36 x 36	9.00	Х	xx.xx	FRESH OIL LOOSE GRAVEL
68	G020-4a	42 x 30	8.75	Х	xx.xx	PLEASE WAIT FOR PILOT CAR
?	WO3-4	48 × 48	16.00	4	xx.xx	BE PREPARED TO STOP
616-10 CONSTRI	.05 Uction sign	NS TOTAL			xxx.xx	* IF LESS THAN TWO (2) MILES, DEL

	FLAG	ASSEMBLIES
	QUANTITY	REMARKS
	EACH	
TOTAL		

\* IF LESS THAN TWO (2) MILES, DELETE SIGN NO. 1.

\*\* ADDITIONAL SIGN NO. 2 USED AS SHOWN ON TRAFFIC CONTROL SHEET 2 OF 3 AND AS DIRECTED BY ENGINEER.

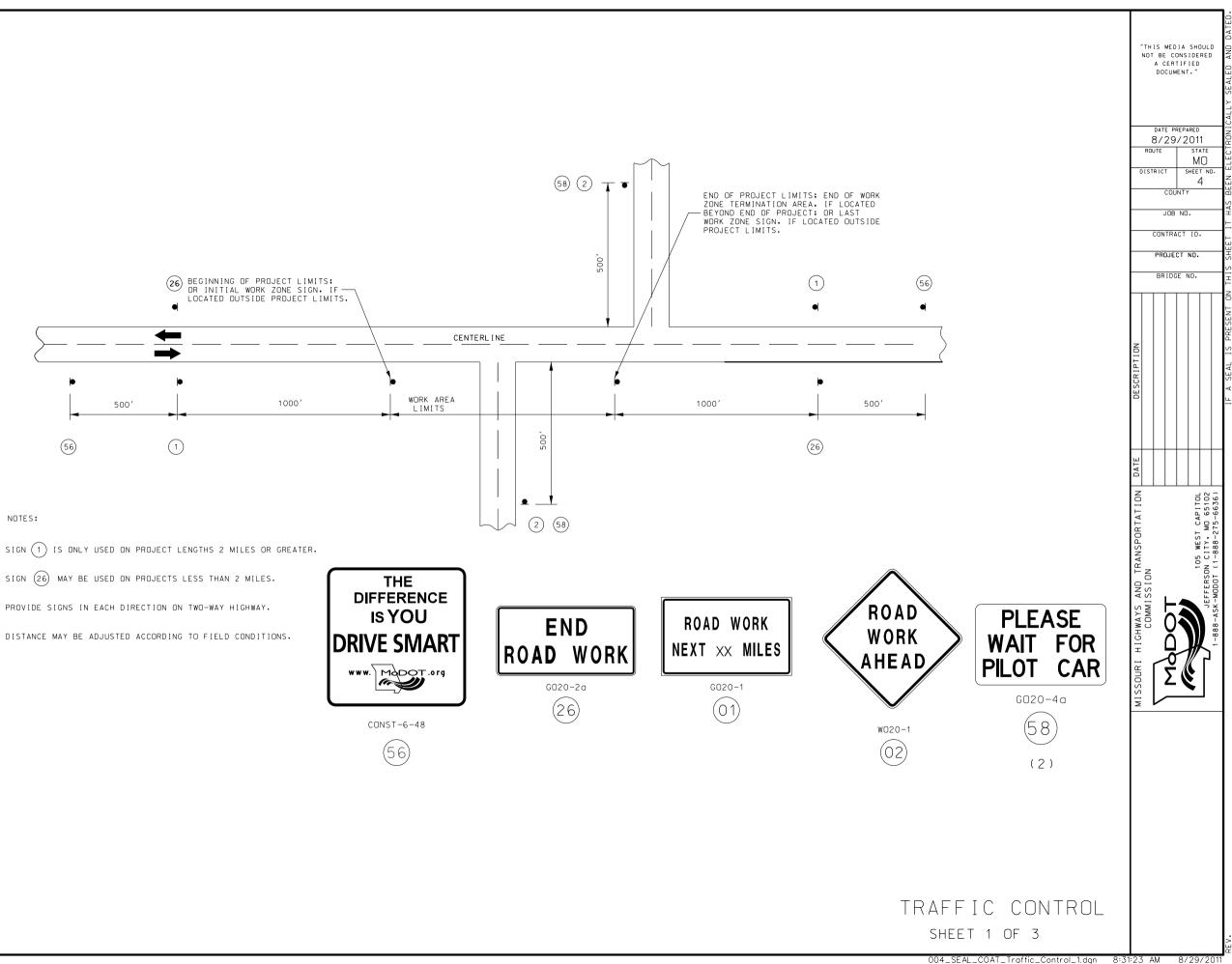
NOTE:

REFER TO STANDARD PLAN 616.10 AND 903.03 FOR SIGN AND SIGN MOUNTING REQUIREMENTS.

Т	EMPO	RARI		ISED PAV E 1 WITH			
LOG	MILE	LOG	MILE	QUANTITY		REMARKS	
				EACH			
			<del>-</del>				
		-	TAL				
NOTE:	FINAL	STRIP	ING DO	NE BY OTHER	s.		

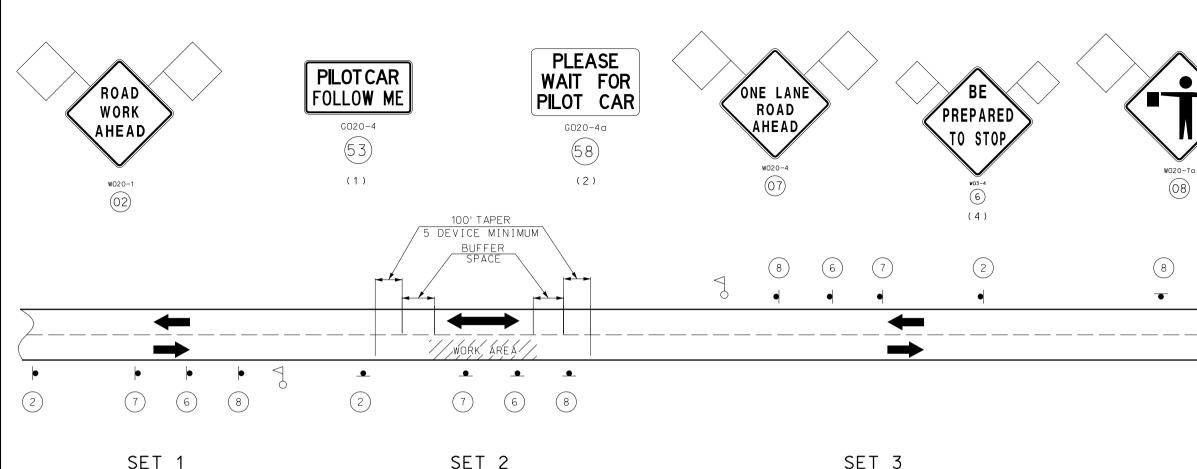
	SEAL COAT QUANTITIES									
LOG MIL	E LOG MILE	NET	AVERAGE	QUANTITY	ASPHALT BINDER	REMARKS				
		LENGTH	WIDTH	AGGREGATE	CRS-2P					
		MILES	FEET	SY	GALLONS					
			TOTALS							

SUMMARY SHEET SHEET 1 OF 1 3-SEAL_COAT_Quantities_PILOT_CAR.dgn 8:28:			-		
59 AM	MISSOURI HIGHWAYS AND TRANSPORTATION	DESCRIPTION	JOB CONTRA PROJE		NOT BE C A CER
8/29/2011	105 WEST CAPITOL JEFFERSON CITY, MO 65102 1-888-ASK-MODOT (1-888-275-6636)		NT NO.	repared 2/2011 state MO	DIA SHOULD ONSIDERED TIFIED ÆNT• "
REV.	-	IF A SEAL IS PRESENT	ON THIS SHEET IT HAS	LECTRONICAL	BEEN ELECTRONICALLY SEALED AND DATED.



004\_SEAL\_COAT\_

Traffic\_Control\_1.dgn



### ACTIVE

## INACTIVE

SIGN SETS 1 AND 3 ARE ACTIVE AND (I.E., SIGNS FACE ONCOMING TRAFFIC).

SIGN SETS 2 AND 4 ARE INACTIVE (I.E., SIGNS DO NOT FACE EITHER DIRECTION OF TRAFFIC) WHEN THE RESURFACING OPERATION IS LOCATED BETWEEN SIGN SETS 1 AND 3.

WHEN SIGN SETS 2 AND 4 ARE ACTIVE, SIGN SETS 1 AND 3 BECOME INACTIVE AND ARE ADVANCED TO BECOME SETS 2 AND 4 WITH SIGN LEGENDS TURNED AWAY FROM BOTH DIRECTIONS OF TRAFFIC. WHEN THE RESURFACING OPERATION ADVANCES TO BETWEEN SIGN SETS 2 AND 4, SIGN SETS 2 AND 4 BECOME ACTIVE (I.E., NEW SIGN SETS 1 AND 3) AND SIGN SETS 1 AND 3 ADVANCED IN THE DIRECTION OF THE OPERATION (I.E., NEW SIGN SETS 2 AND 4).

S - FLAGGER

NOTES:

DAYLIGHT FLAGGING OPERATIONS ONLY.

CHANNELIZING DEVICES LOCATED DOWNSTREAM OF THE ONE-LANE, TWO-WAY TAPER ARE OPTIONAL. THESE DEVICES SHOULD BE ELIMINATED WHEN THEIR USE WILL REDUCE THE USABLE LANE WIDTH, INCLUDING ANY ACCEPTABLE SHOULDERS, TO LESS THAN 10' OR WILL SIGNIFICANTLY AFFECT THE RESURFACING OPERATION.

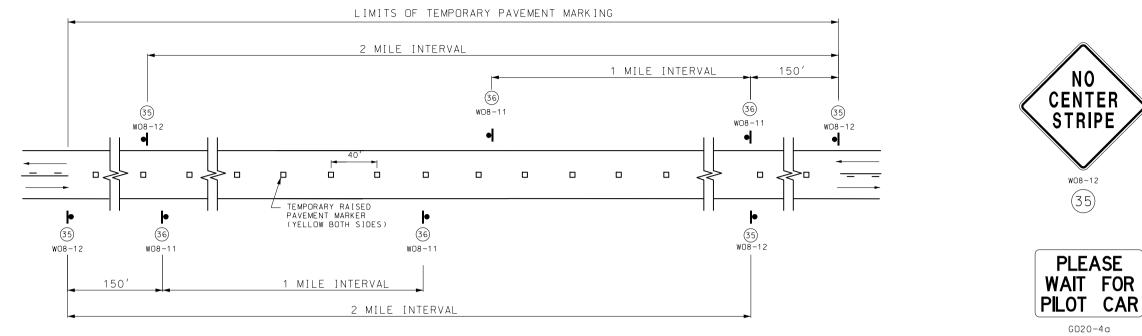
FLAG ASSEMBLIES FOR SIGNS WILL BE PAID FOR AS EACH PER SIGN, EXCEPT FOR SIGN W020-7A WHICH IS SUBSIDIARY TO THE SIGN.

(1) SIGN 58 . "PILOT CAR FOLLOW ME" SHALL BE IN CONTRACTOR'S RESPONSIBILITY WHEN IN USE DURING OPERATION.

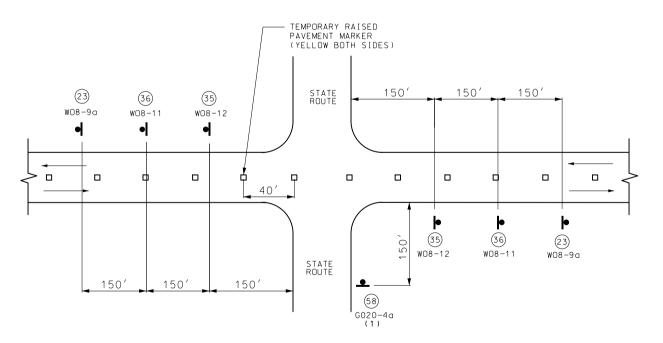
(2) FOR PLACEMENT OF SIGN 53 , SEE SHEET 7.

ACTIVE

BE REPARED TO STOP wos-4 6 (4)	W020-7a (08)			DATE PREPARED 8/29/2011 ROUTE STATE MO DISTRICT SHEET NO. 5 COUNTY JOB NO. CONTRACT ID. PROJECT NO.
2 •	8) •	<ul> <li>6</li> <li>7</li> <li><b>▼</b></li> <li><b>▼</b></li> </ul>		BRIDGE NO.
	FOR ADVANCE SIGN	SET 4 INACTIVE	ΤΡΑΝΚΕΩΩΡΙΑΤΙΟΝ DATE	NN STORIALION 105 WEST CAPITOL 105 WEST CAPITOL 105 UCITY, MD 65102 11-888-275-6536)
SPEED (1)         MPH         0 - 35         40 - 45         50 - 55         60 - 70	NON-DIVIDED HIGHWAYS 200 350 500 SA - 1000 FT. AND SC -		ענככטיום הוכחשאיא אים	
<ul> <li>(1) POSTED SPEE</li> <li>(2) SPACING BE AND FLAGGEE CONDITION.</li> <li>(3) SPACINGS M. MEET FIELD</li> <li>(4) SIGN MANDA</li> </ul>	FEET UNLESS OTHERW ED LIMIT PRIOR TO F TWEEN SIGNS, BETWEE R, BEGINNING OF TAF AY BE ADJUSTED AS N CONDITIONS.	ROAD WORK. En last sign Per or signed Necessary to Y Road closure		
DIRECTIONS	FOR TEMPORARY ROAD May be stopped at XIMUM of 20 Minutes C	THE SAME TIME	TROL	







## SIGN SPACING AT STATE ROUTE INTERSECTIONS

(1) ADDITIONAL SIDEROADS MAY BE SIGNED AS DIRECTED BY THE ENGINEER.

#### NOTES:

SIGN (35) AND TEMPORARY PA WHERE CENTERLINE STRIPIN REMOVED. SIGNS ARE TO RE PERMANENT CENTERLINE PAV SIGNS SHALL BE COVERED O CENTERLINE MARKING HAS B

(58)

SIGN 35 IS PLACED AT APPI AND AT STATE ROUTE JUNCT AT A JUNCTION IS WITHIN MAINLINE SIGN 35 , THE L

ALL SIGNS SHALL BE POST STANDARD PLAN 616.10 AND

TEMPORARY RAISED PAVEMEN SHALL BE INSTALLED PRION

006\_SEAL\_

		NOT 4	S MED BE C Cer Docum	ONS TIF	IDEF IED		SEALED AN	
FRESH OIL			ATE P				ELECTRONICALLY	
LOOSE		ROU"	/29 TE		STA MI	TE	ECTRI	
GRAVEL	D	ISTR	ICT	s	HEET 6	NO		
			COL	JN T Y			S BEEN	
SPECIAL			JOB	NO	•		IT HAS	
(36)			ONTRA				SHEET	1
			PROJE					
			BRID	GE M	10.		ON THIS	
	DESCRIPTION						IF A SEAL IS PRESENT C	
	DATE						_	
PAVEMENT MARKING INSTALLED PING HAS BEEN COVERED OR D REMAIN IN PLACE UNTIL THE PAVEMENT MARKINGS ARE IN PLACE. D OR REMOVED WHEN PAVEMENT	MISSOURI HIGHWAYS AND TRANSPORTATION	COMMISSION	MODOT			JEFFERSO	1-888-ASK-MUDUL (1-888-2/5-6636)	
APPROXIMATELY TWO-MILE INTERVALS APPROXIMATELY TWO-MILE INTERVALS UNCTIONS. WHEN THE INSTALLATION HIN ONE-EIGHTH MILE OF THE NORMAL HE LATTER MAY BE ELIMINATED. DST MOUNTED AND IN ACCORDANCE WITH								
AND 903.03. MENT MARKERS TYPE 1 WITH COVERS RIOR TO APPLICATION OF SEAL COAT.								
TRAFFIC CONTROL Sheet 3 of 3	7.40						REV.	
L_COAT_Traffic_Control_3_PILOT_CAR.dgn 8:33	5:12	AN	И	8/	29/	<sup>,</sup> 20	ш	